

Title Mike Rylko Park Nature Classroom

02/26/2024

id. 45685243

by Timothy Howe in Member District ADA Project Request

530 Bernard Dr Buffalo Grove, Illinois **United States** 8478502163 thowe@bgparks.org

Original Submission

02/26/2024

Score	n/a
Name	Tim Howe
Job Title	Director of Parks and Planning
E-mail Address	thowe@bgparks.org
Phone Number	8478502100
Park District	Buffalo Grove
Project Location	Mike Rylko Park Nature Classroom
Project Status	New
Project Type	Routes and Surfaces Recreation Facilities and Amenities
Recreation Facilities and Amenities- select a Project Category below:	Benches- Picnic Tables
Routes and Surfaces- select a Project Category below:	Accessible Routes- Means of Egress Sidewalks Walking Surfaces
Benefits of the Project	Accessible pathways that lead to water feature, future shelter, native plant areas and nature classroom. Also purchase of two ADA benches
Items that will become ADA Compliant	New accessible areas to our Nature Classroom. Two need ADA tables.

The project is designed or constructed, or applies human resources, to comply with:

The 2010 Standards for Accessible Design

Upload Project Related Files, Photos, Videos or Audio

Upland_Design_Nature_Classroom.pdf

Nature_Classroom_Drawing.pdf

Hacienda_Nature_Classroom.pdf

Budget Table for ADA Related Expenses

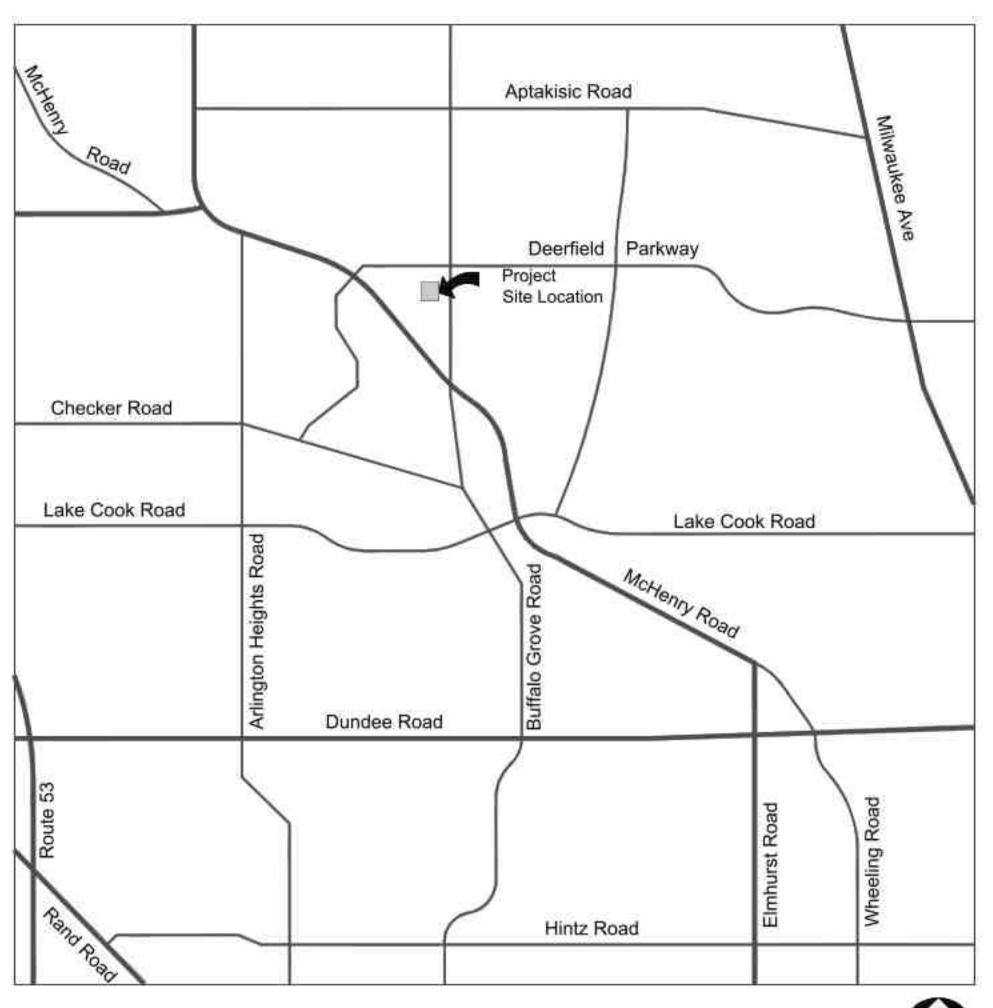
Budget Table.xlsx

ADA Dollars Requested 38172.5

Notes related to requested amount







LOCATION MAP

LANDSCAPE ARCHITECT:



IL License 060-007797

CIVIL ENGINEER
Gewalt Hamilton Associates, Inc.
625 Forest Edge Drive
Vernon Hills, Illinois 60061
IL License 184-000922

2023 RYLKO PARK IMPROVEMENTS

1000 N Buffalo Grove Rd, Buffalo Grove, Illinois 60089



BUFFALO Buffalo Grove Park District

530 Bernard Drive Buffalo Grove, Illinois 60089

Partially Funded by Illinois Department of Natural Resources
Public Museum Grant No. MC 21-003
SHEET INDEX

RAUPP MUSEUM NATURE CLASSROOM DEVELOPMENT PHASE II

- L1.0 Title Sheet
- L2.0 Existing Conditions & Removals Plan
- L3.0 Layout Plan
- L4.0 Dimension Plan Paving
- L4.1 Dimension Plan Structures
- L4.2 Concrete Joint Plan
- L5.0 Grading Plan
- L5.1 Utility Plan
- L6.0 Landscape Plan
- L7.0 Construction Details
- L7.1 Construction Details
- _7.2 Construction Details
- _7.3 Construction Details

RYLKO PARK IMPROVEMENTS - INLINE SKATE RINK REDEVELOPMENT

- C1 Existing Conditions / Demolition Plan
- C2 Geometric Plan
- C3 Utility Plan
- C4 Grading Plan
- C5 Nature Garden & Grading Plan
- C6 Alternate A Alcott Park Path Improvement
- C7 Soil Erosion & Sediment Control Plan
- C8 SESC Details
- C9 Details
- C10 General Notes & SESC Notes
- C11 Alternate D Rylko Path Resurfacing
- C12 Alternate D Rylko Path Resurfacing

This project has been prepared by and reviewed by Licensed Landscape Architect Michelle A. Kelly # 157.001002 Heath A. Wright # 157.000994 Maria Blood # 157.001511

REVISIONS MB/AJ ISSUE FOR BID 06DEC2022 ORIGINAL ISSUE DATE ISSUE FOR BID 06DEC2022

PROJECT NUMBER

PROJECT NAME

2023 RYLKO
PARK
IMPROVEMENTS

SHEET TITLE

Call Before

ONE CALL SYSTEM

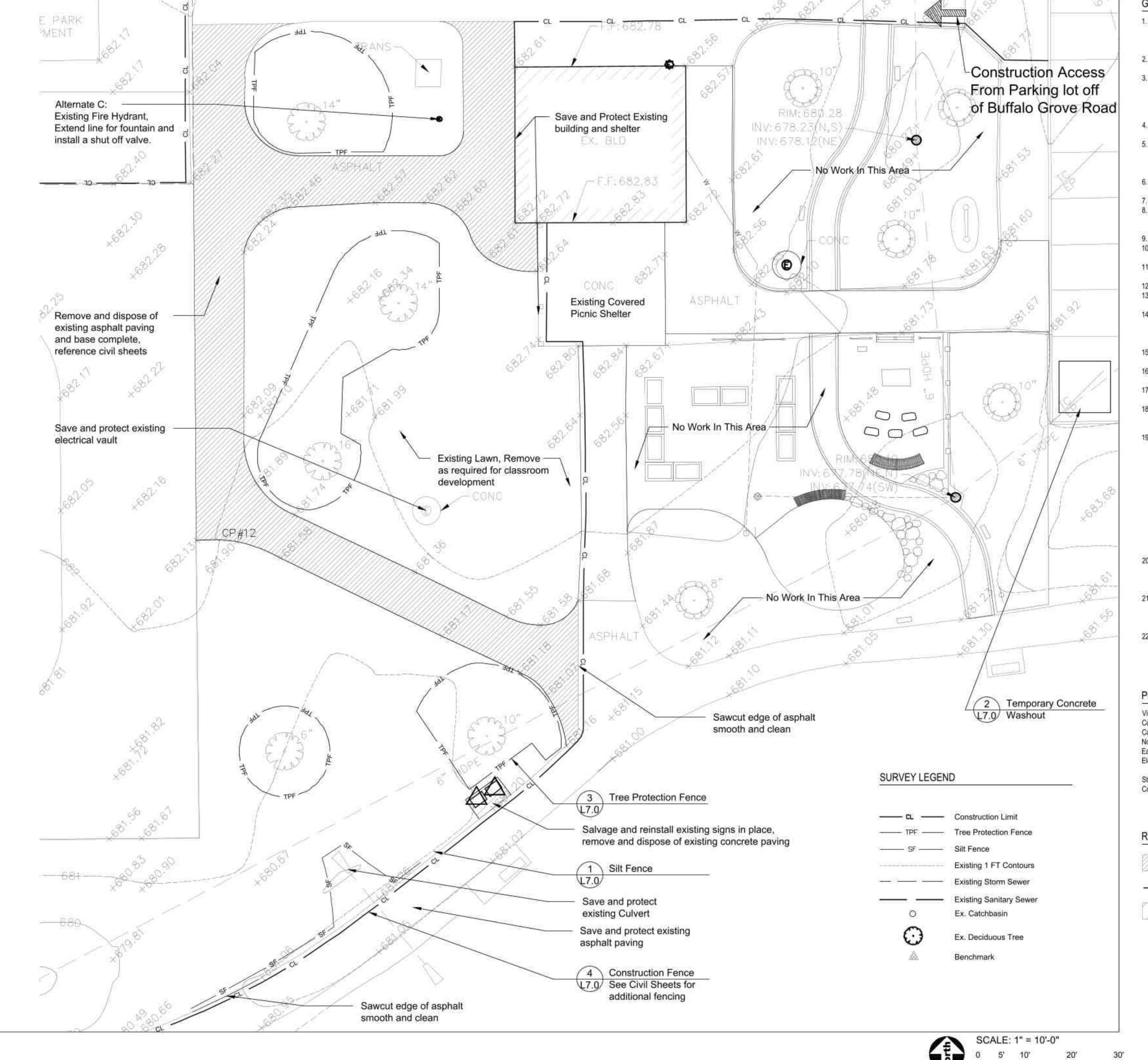
800.892.0123

You Dig

Title Sheet

SHEET NUMBER

L1.0



GENERAL NOTES: EXISTING CONDITIONS & REMOVALS

- The Contractor is to locate all utilities, public and private, prior to beginning construction. Contractor will be responsible for any damages to utilities caused by their work. Contact J.U.L.I.E. 72 hours prior to construction at 1-800-982-0123 or (811) for location of utilities and contractor shall be responsible for protection of the same.
- Site conditions are shown based upon available information, contractor to verify all existing conditions prior to bidding.
- The contractor shall be responsible for the protection of all private utilities even though they may not be shown on the plans. Any utility damaged during the construction shall be repaired or replaced to the satisfaction of the Owner at the contractor's expense. No tree shall be planted within 10 lateral feet of any underground waterline, sewer line, transmission line or other utility.
 - Contours and elevations shown hereon are referenced to the North American vertical datum of 1988 (navd88)
 - A Topographic Survey was completed for the Owner by: Gewalt Hamilton Associates, Inc.
 - 625 Forest Edge Drive Vernon Hills, Illinois 60061 Phane: 847-478-9700
- The Contractor shall walk the site prior to submitting a bid to be fully familiar with site
- The Contractor shall protect and preserve all section, property or survey reference markers. Tree Protection Fence to be installed as shown on plans and details prior to beginning construction. (incidental to cost). Do not drive, store equipment or materials within dripline of existing trees that are to be saved. Hold necessary disturbance to a minimum.
- Contractor will be held responsible for damage to items not scheduled for removal.
- Contractor shall repair or replace all damaged sidewalks, curbs or paving to remain in place that were damaged as a result of work stated in contract documents.
- No excavations are to be left open to foul weather, rain, snow, etc. which would necessitate
- further excavation and additional sub grade materials. 12. Work site safety is the responsibility of the Contractor.
- Vehicular Construction access shall be at one location to minimize damage. Construction access shall be approved by the Owner's representative.
- 14. Construction Limits: Construction Limits are as noted on plans. Do not store equipment or stockpile materials outside of construction limits. Any areas disturbed as a result of construction shall be restored to lawn or other surface by contractor to match pre-construction condition.
- Topsoil may be stockpiled for redistribution as needed. Excess topsoil, debris and plant material to be removed off site and disposed of legally.
- Construction fence shall be installed prior to beginning construction. Construction fence to be free standing chainlink. (incidental to contract).
- Place erosion control measures as required to eliminate sedimentation into non-construction areas and as shown on plans and details prior to beginning construction.
- Before beginning work at the site and throughout the course of the work contractor to inspect and verify the location and condition of every item affected by the work under this contract

and report discrepancies to the Owner's Representative before beginning work.

- Should discrepancies appear among the contract documents or between the contract documents and existing conditions, the contractor shall request an interpretation from the Owner's Representative before bidding. If the contractor fails to make such requests, it is presumed that both provisions were included in the bid, and the Owner's Representative shall determine which of the conflicting requirements shall govern. The contractor shall perform the work at no additional cost to the Owner in accordance with the Owner's Representative determination. Where conflicts exists between or within the contract documents between and applicable standards, codes, ordinances or manufacturers recommendations, and clarification has not been requested from the Owner's Representative prior to bidding as provided for above, the more stringent or higher quality standard shall prevail. Large scale drawings shall take precedence over small scale drawings, figured dimensions on the drawings over scaled dimensions and noted material over graphic representations.
- The contractor shall provide all work and materials which any section or part of the drawings, specifications or conditions require them to provide, regardless of whether such requirement is or is not faithfully repeated in other parts of the documents thereof to which the provisions
- All necessary site work permits will be obtained by Owner. Contractor and all subcontractors shall register and pay associated fees to the Building Department. Contractor is responsible for following permit requirements including coordination of inspections and/or reinspections
- 22. Contractor shall follow all permit requirements as part of the project.

PROJECT BENCHMARK

Village of Buffalo Grove Control Monument Number 10 North Northing: 2004770.14 (FT) Easting: 1083856.44 (FT) Elevation: 681.97 NAVD 88

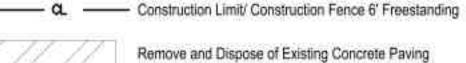
Control Monument Number 11 South Northing: 2004975.52 (FT) Easting: 1083785,11 (FT) Elevation: 682,40 NAVD 88

State of Illinois County of Lake

REMOVALS LEGEND



Remove and Dispose of Existing Asphalt Paving



Remove and Dispose of Existing Concrete Paving



Salvage and replace item as marked



530 Bernard Drive Buffalo Grove, Illinois 60089 Phone: 847-850-2100

PROJECT

Raupp Museum **Nature** Classroom Development Phase II

1000 N Buffalo Grove Road, Buffalo Grove, Illinois 60089

PROJECT TEAM



Landscape Architecture & Park Planning 1250 W 18th St, Chicago, Illinois 60608 24042 Lockport St, Plainfield, Illinois 60544 815-254-0091 www.uplandDesign.com

CIVIL ENGINEER Gewalt Hamilton Associates, Inc. 625 Forest Edge Drive Vernon Hills, Illinois 60061 Phone: 847-478-9700

AJ/MB	ISSUE FOR BID	06DEC20
	Ĭ	Ì

PROJECT NUMBER

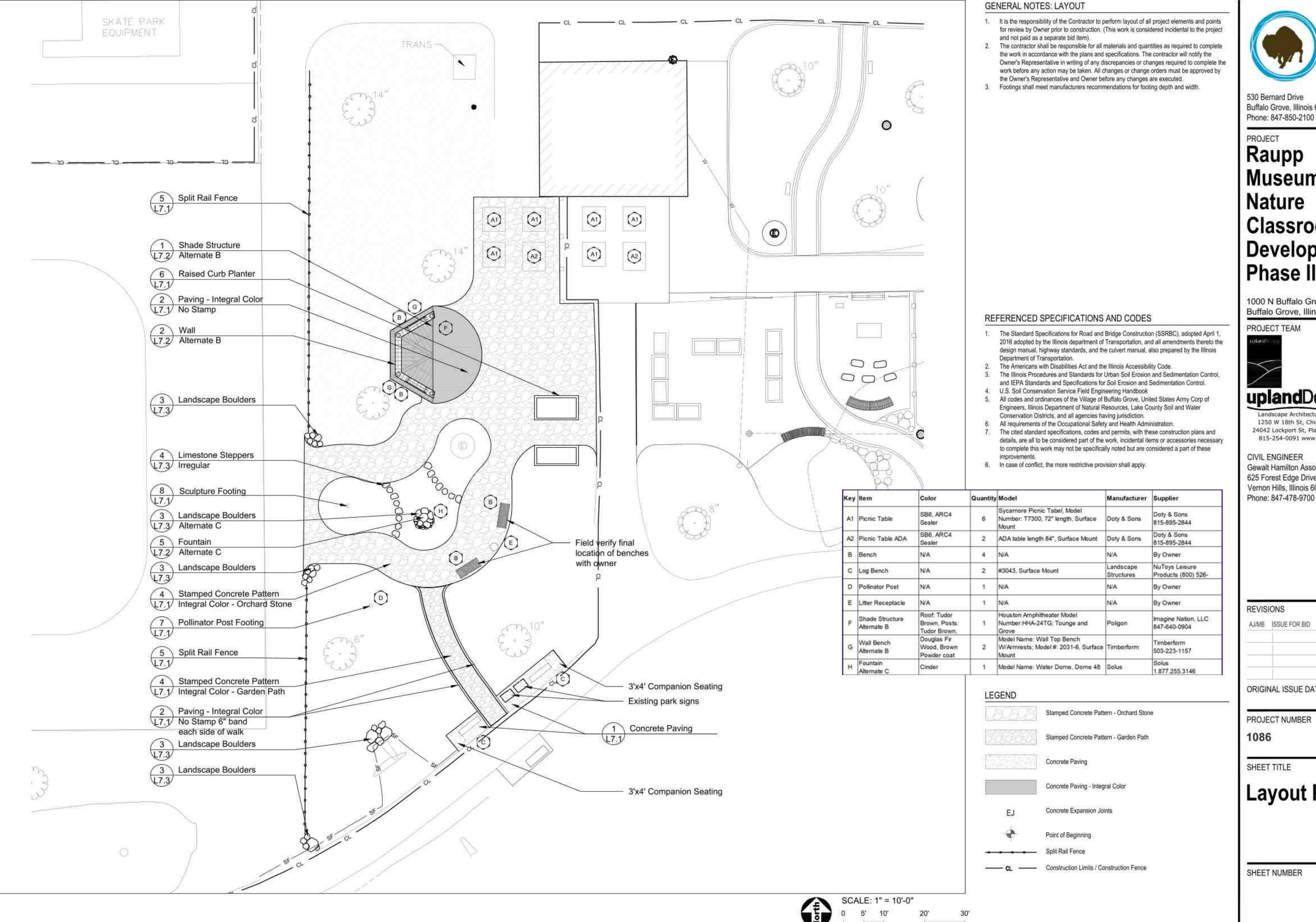
1086

SHEET TITLE

Existing Conditions & Removals Plan

SHEET NUMBER

L2.0



BUFFALO

530 Bernard Drive Buffalo Grove, Illinois 60089

PROJECT

Raupp Museum **Nature** Classroom Development Phase II

1000 N Buffalo Grove Road, Buffalo Grove, Illinois 60089

PROJECT TEAM



Landscape Architecture & Park Planning 1250 W 18th St, Chicago, Illinois 60608 24042 Lockport St, Plainfield, Illinois 60544 815-254-0091 www.uplandDesign.com

CIVIL ENGINEER Gewalt Hamilton Associates, Inc. 625 Forest Edge Drive Vernon Hills, Illinois 60061 Phone: 847-478-9700

EAID	IONS	
ИМВ	ISSUE FOR BID	06DEC2

ORIGINAL ISSUE DATE

PROJECT NUMBER

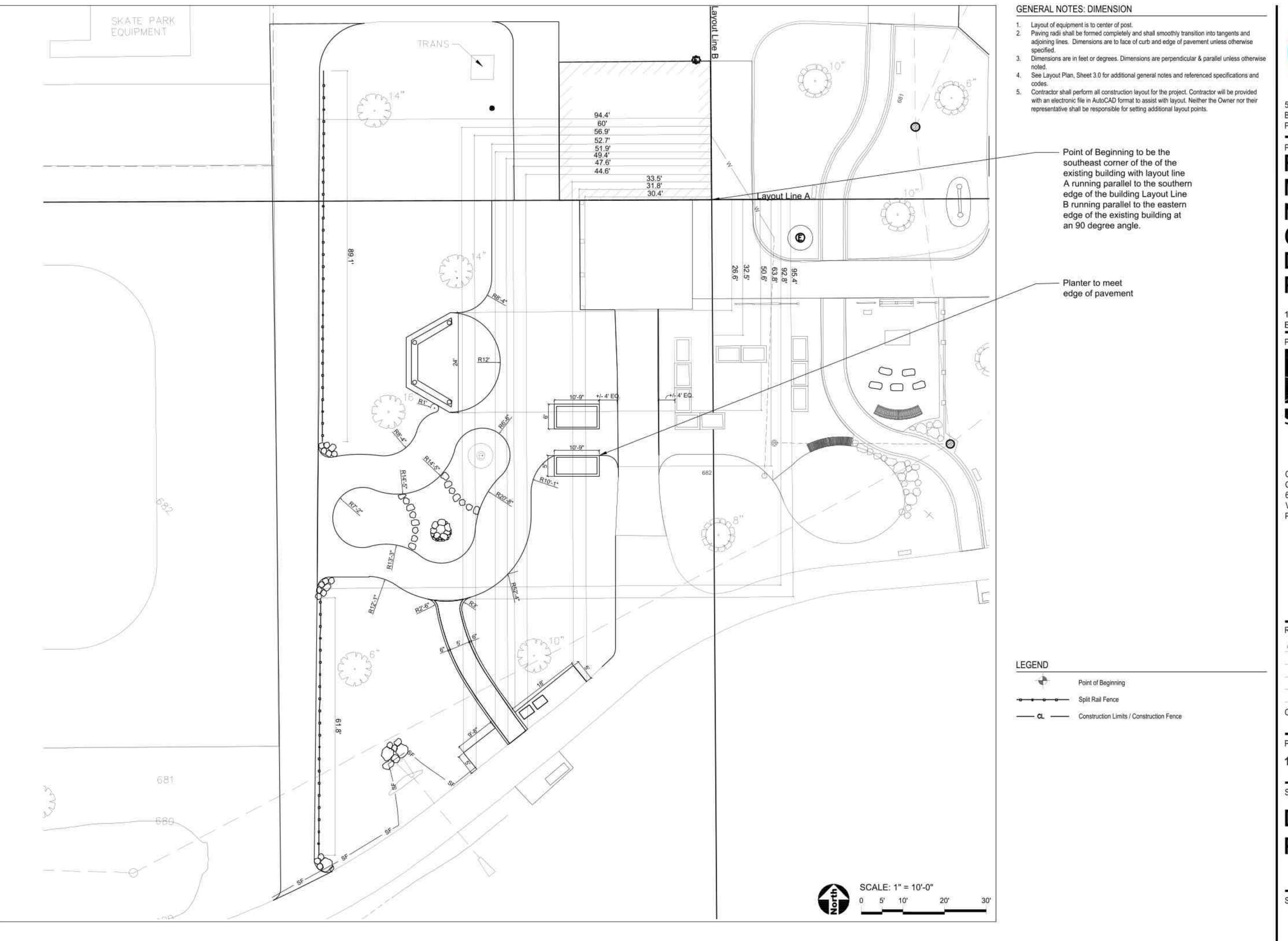
1086

SHEET TITLE

Layout Plan

SHEET NUMBER

L3.0





530 Bernard Drive Buffalo Grove, Illinois 60089 Phone: 847-850-2100

PROJECT

Raupp Museum Nature Classroom Development Phase II

1000 N Buffalo Grove Road, Buffalo Grove, Illinois 60089

PROJECT TEAM



Landscape Architecture & Park Planning 1250 W 18th St, Chicago, Illinois 60608 24042 Lockport St, Plainfield, Illinois 60544 815-254-0091 www.uplandDesign.com

CIVIL ENGINEER
Gewalt Hamilton Associates, Inc.
625 Forest Edge Drive
Vernon Hills, Illinois 60061
Phone: 847-478-9700

REVISIONS

AJ/MB ISSUE FOR BID 06DEC203

ORIGINAL ISSUE DATE

PROJECT NUMBER

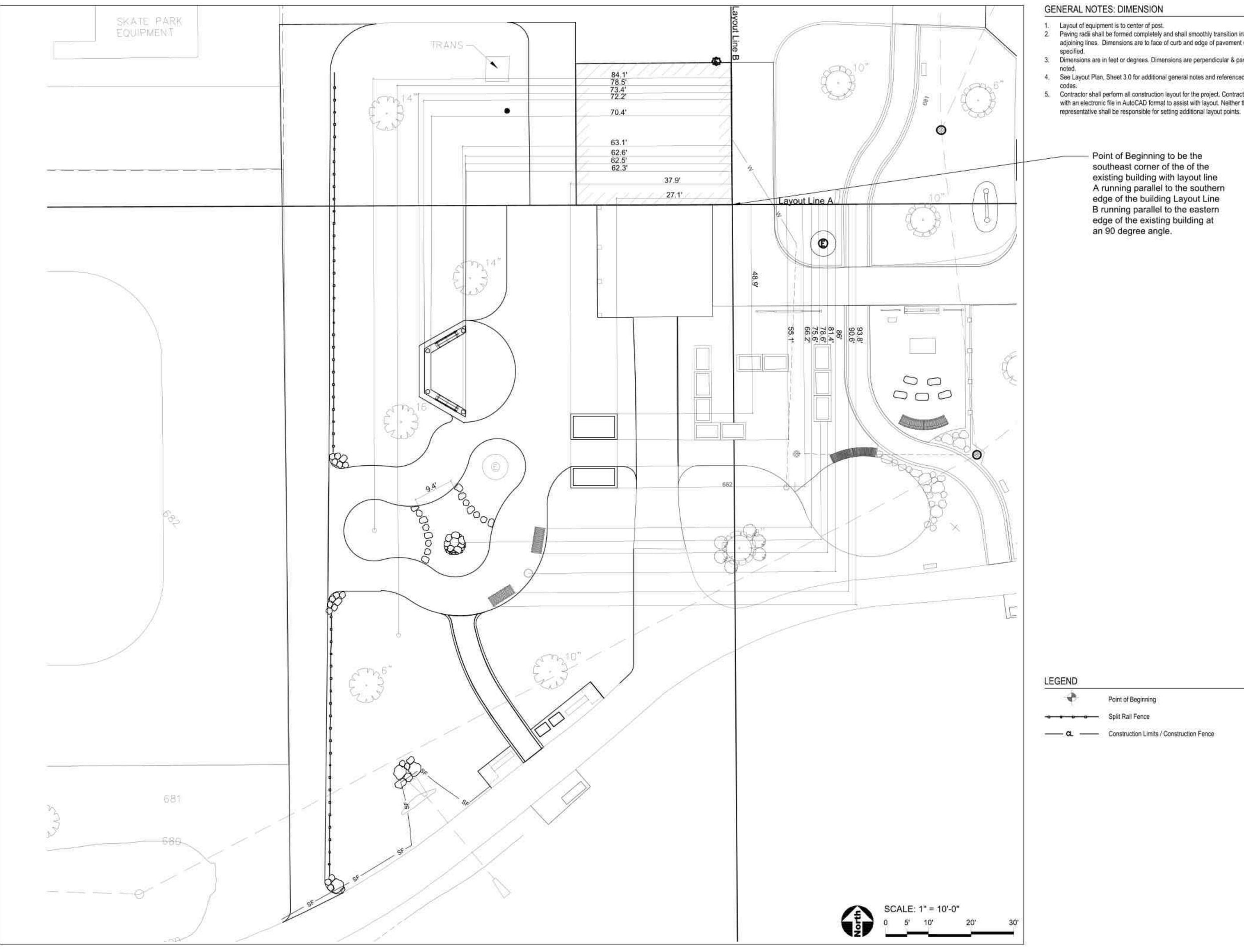
1086

SHEET TITLE

Dimension Plan - Paving

SHEET NUMBER

L4.0



- Paving radii shall be formed completely and shall smoothly transition into tangents and adjoining lines. Dimensions are to face of curb and edge of pavement unless otherwise
 - Dimensions are in feet or degrees. Dimensions are perpendicular & parallel unless otherwise
- See Layout Plan, Sheet 3.0 for additional general notes and referenced specifications and
- Contractor shall perform all construction layout for the project. Contractor will be provided with an electronic file in AutoCAD format to assist with layout. Neither the Owner nor their

southeast corner of the of the existing building with layout line A running parallel to the southern edge of the building Layout Line B running parallel to the eastern edge of the existing building at



530 Bernard Drive Buffalo Grove, Illinois 60089 Phone: 847-850-2100

PROJECT

Raupp Museum **Nature** Classroom Development Phase II

1000 N Buffalo Grove Road, Buffalo Grove, Illinois 60089

PROJECT TEAM



Landscape Architecture & Park Planning 1250 W 18th St, Chicago, Illinois 60608 24042 Lockport St, Plainfield, Illinois 60544 815-254-0091 www.uplandDesign.com

CIVIL ENGINEER Gewalt Hamilton Associates, Inc. 625 Forest Edge Drive Vernon Hills, Illinois 60061 Phone: 847-478-9700

AJ/MB	ISSUE FOR BID	06DEC202

PROJECT NUMBER

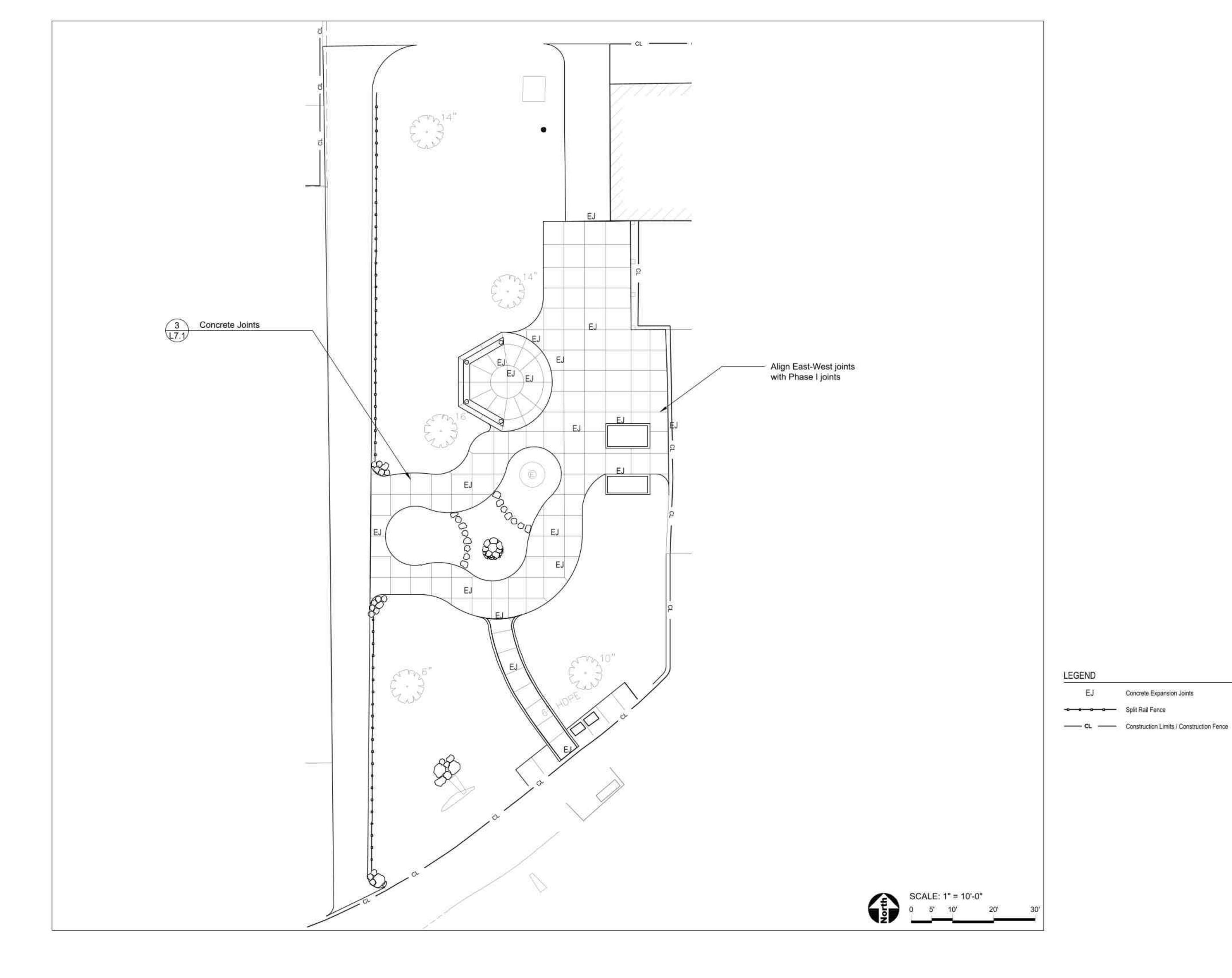
1086

SHEET TITLE

Dimension Plan -**Structures**

SHEET NUMBER

L4.1





530 Bernard Drive Buffalo Grove, Illinois 60089 Phone: 847-850-2100

PROJECT

Raupp Museum **Nature** Classroom Development Phase II

1000 N Buffalo Grove Road, Buffalo Grove, Illinois 60089

PROJECT TEAM



Landscape Architecture & Park Planning 1250 W 18th St, Chicago, Illinois 60608 24042 Lockport St, Plainfield, Illinois 60544 815-254-0091 www.uplandDesign.com

CIVIL ENGINEER Gewalt Hamilton Associates, Inc. 625 Forest Edge Drive Vernon Hills, Illinois 60061 Phone: 847-478-9700

	IONS	
J/MB	ISSUE FOR BID	06DEC2022
	1	
	Ì	

PROJECT NUMBER

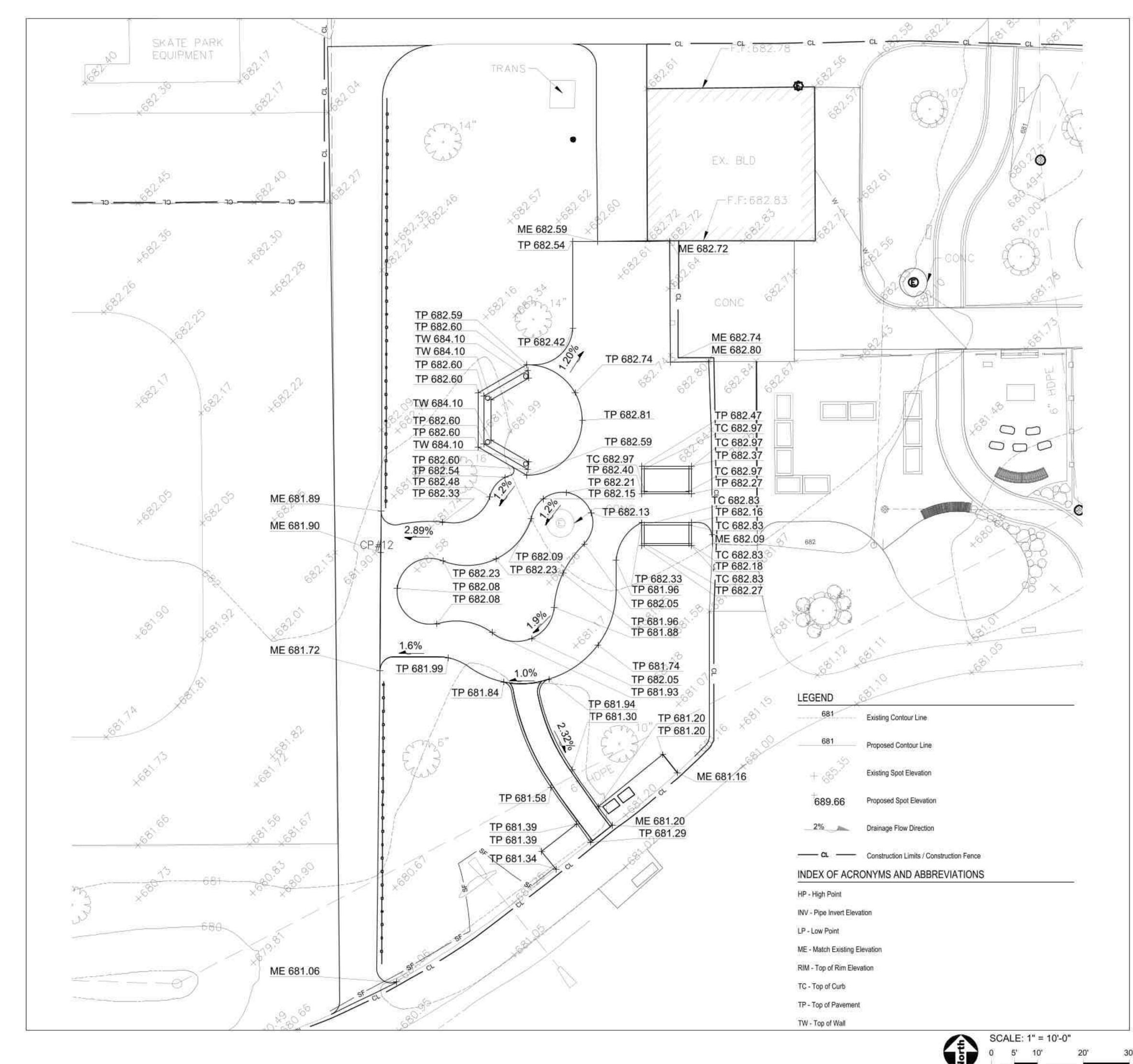
1086

Concrete Expansion Joints

SHEET TITLE

Concrete Joint Plan

SHEET NUMBER



GENERAL NOTES: GRADING

- Finished surfaces to be smooth and even with no abrupt or awkward changes in grade.
 Paving to meet adjacent grades flush and smooth.
- 2. Contractor shall restore all areas disturbed as a result of construction.
- All walks, drives and paved areas are to follow ADA per incorporated specifications. Any
 deviation shall be removed and reinstalled to follow this law.
- All Accessible Route paving shall not exceed 4.5% in any direction. Cross slopes shall be less than 2%. Contractor shall slope all walks and stabs to eliminate ponding. ADA Turning Radius paving shall be less than 2% in all directions.
- This work shall include the excavation, stockpile, and placement of topsoil and suitable excavated material along with removal of all excess topsoil and debris off site and dispose of legally.
 - Follow the Illinois Procedures and Standards for Urban Soil Erosion and Sedimentation Control, IEPA Standards and Specifications for Soil Erosion and Sedimentation Control, and U.S. Soil Conservation Service Field Engineering Handbook
 - U.S. Soil Conservation Service Field Engineering Handbook.

 Transitions between paving types (i.e. concrete to asphalt) shall be smooth. Transitions not to exceed 1/8" vertical or horizontal difference.
- Finished surfaces to be smooth and even with no abrupt or awkward changes in grade.
 Paving to meet adjacent grades flush and smooth.

LAKE COUNTY STORMWATER MANAGEMENT COMMISSION SOIL EROSION AND SEDIMENT CONTROL CONSTRUCTION NOTES

- SEDIMENT CONTROL MEASURES SHALL BE INSTALLED PRIOR TO THE COMMENCEMENT OF HYDROLOGIC DISTURBANCE OF UPLAND AREAS.
- B. FOR THOSE DEVELOPMENTS THAT REQUIRE A DESIGNATED EROSION CONTROL INSPECTOR (DECI), INSPECTIONS AND DOCUMENTATION SHALL BE PERFORMED, AT A MINIMUM:
- UPON COMPLETION OF SEDIMENT AND RUNOFF CONTROL MEASURES (INCLUDING PERIMETER CONTROLS AND DIVERSIONS), PRIOR TO PROCEEDING WITH ANY OTHER EARTH DISTURBANCE OR GRADING.
- AFTER EVERY SEVEN (7) CALENDAR DAYS OR STORM EVENT WITH GREATER THAN 0.5 INCH OF RAINFALL OR LIQUID EQUIVALENT PRECIPITATION.
- C. SOIL DISTURBANCE SHALL BE CONDUCTED IN SUCH A MANNER AS TO MINIMIZE EROSION. IF STRIPPING, CLEARING, GRADING, OR LANDSCAPING ARE TO BE DONE IN PHASES, THE PERMITTEE SHALL PLAN FOR APPROPRIATE SOIL EROSION AND SEDIMENT CONTROL MEASURES.
- D. A STABILIZED MAT OF CRUSHED STONE MEETING IDOT GRADATION CA-1 UNDERLAIN WITH FILTER FABRIC AND IN ACCORDANCE WITH THE ILLINOIS URBAN MANUAL, OR OTHER APPROPRIATE MEASURE(S) AS APPROVED BY THE ENFORCEMENT OFFICER, SHALL BE INSTALLED AT ANY POINT WHERE TRAFFIC WILL BE ENTERING OR LEAVING A CONSTRUCTION SITE. SEDIMENT OR SOIL REACHING AN IMPROVED PUBLIC RIGHT-OF-WAY, STREET, ALLEY OR PARKING AREA SHALL BE REMOVED BY SCRAPING OR STREET CLEANING AS ACCUMULATIONS WARRANT AND TRANSPORTED TO A CONTROLLED SEDIMENT DISPOSAL AREA.
- E. TEMPORARY DIVERSIONS SHALL BE CONSTRUCTED AS NECESSARY TO DIRECT ALL RUNOFF FROM HYDROLOGICALLY DISTURBED AREAS TO AN APPROPRIATE SEDIMENT TRAP OR BASIN.
- F. DISTURBED AREAS SHALL BE STABILIZED WITH TEMPORARY OR PERMANENT MEASURES WITHIN SEVEN (7) CALENDAR DAYS FOLLOWING THE END OF ACTIVE HYDROLOGIC DISTURBANCE OR REDISTURBANCE.
- G. ALL STOCKPILES SHALL HAVE APPROPRIATE MEASURES TO PREVENT EROSION. STOCKPILES SHALL NOT BE PLACED IN FLOOD PRONE AREAS OR WETLANDS AND DESIGNATED BUFFERS.
- DESIGNATED BUFFERS.

 H. SLOPES STEEPER THAN 3H:1V SHALL BE STABILIZED WITH APPROPRIATE MEASURESAS APPROVED BY THE ENFORCEMENT OFFICER.
- APPROPRIATE EROSION CONTROL BLANKET SHALL BE INSTALLED ON ALL INTERIOR DETENTION BASIN SIDE SLOPES BETWEEN THE NORMAL WATER LEVEL AND HIGH WATER LEVEL.
- J. STORM SEWERS THAT ARE OR WILL BE FUNCTIONING DURING CONSTRUCTION SHALL BE PROTECTED BY AN APPROPRIATE SEDIMENT CONTROL MEASURE.
- K. IF DEWATERING SERVICES ARE USED, ADJOINING PROPERTIES AND DISCHARGE LOCATIONS SHALL BE PROTECTED FROM EROSION AND SEDIMENTATION. DISCHARGES SHALL BE ROUTED THROUGH AN APPROVED ANIONIC POLYMER DEWATERING SYSTEM OR A SIMILAR MEASURE AS APPROVED BY THE ENFORCEMENT OFFICER. DEWATERING SYSTEMS SHOULD BE INSPECTED DAILY DURING OPERATIONAL PERIODS. THE ENFORCEMENT OFFICER, OR APPROVED REPRESENTATIVE, MUST BE PRESENT AT THE COMMENCEMENT OF DEWATERING ACTIVITIES.
- L. IF INSTALLED SOIL EROSION AND SEDIMENT CONTROL MEASURES DO NOT MINIMIZE SEDIMENT LEAVING THE DEVELOPMENT SITE, ADDITIONAL MEASURES SUCH AS ANIONIC POLYMERS OR FILTRATION SYSTEMS MAY BE REQUIRED BY THE ENFORCEMENT OFFICER.
- M. ALL TEMPORARY AND PERMANENT EROSION CONTROL MEASURES MUST BE MAINTAINED AND REPAIRED AS NEEDED. THE PROPERTY OWNER SHALL BE ULTIMATELY RESPONSIBLE FOR MAINTENANCE AND REPAIR.
- N. ALL TEMPORARY SEDIMENT CONTROL MEASURES SHALL BE REMOVED WITHIN 30 DAYS AFTER FINAL SITE STABILIZATION IS ACHIEVED OR AFTER THE TEMPORARY MEASURES ARE NO LONGER NEEDED.
- THE EROSION CONTROL MEASURES INDICATED ON THE PLANS ARE THE MINIMUM REQUIREMENTS. ADDITIONAL MEASURES MAY BE REQUIRED, AS DIRECTED BY THE ENGINEER, ENFORCEMENT OFFICER, OR OTHER GOVERNING AGENCY.



530 Bernard Drive Buffalo Grove, Illinois 60089 Phone: 847-850-2100

PROJECT

Raupp Museum Nature Classroom Development Phase II

1000 N Buffalo Grove Road, Buffalo Grove, Illinois 60089

PROJECT TEAM



Landscape Architecture & Park Planning 1250 W 18th St, Chicago, Illinois 60608 24042 Lockport St, Plainfield, Illinois 60544 815-254-0091 www.uplandDesign.com

CIVIL ENGINEER
Gewalt Hamilton Associates, Inc.
625 Forest Edge Drive
Vernon Hills, Illinois 60061
Phone: 847-478-9700

AJ/MB	ISSUE FOR BID	06DEC2022
	1	
	İ	

PROJECT NUMBER

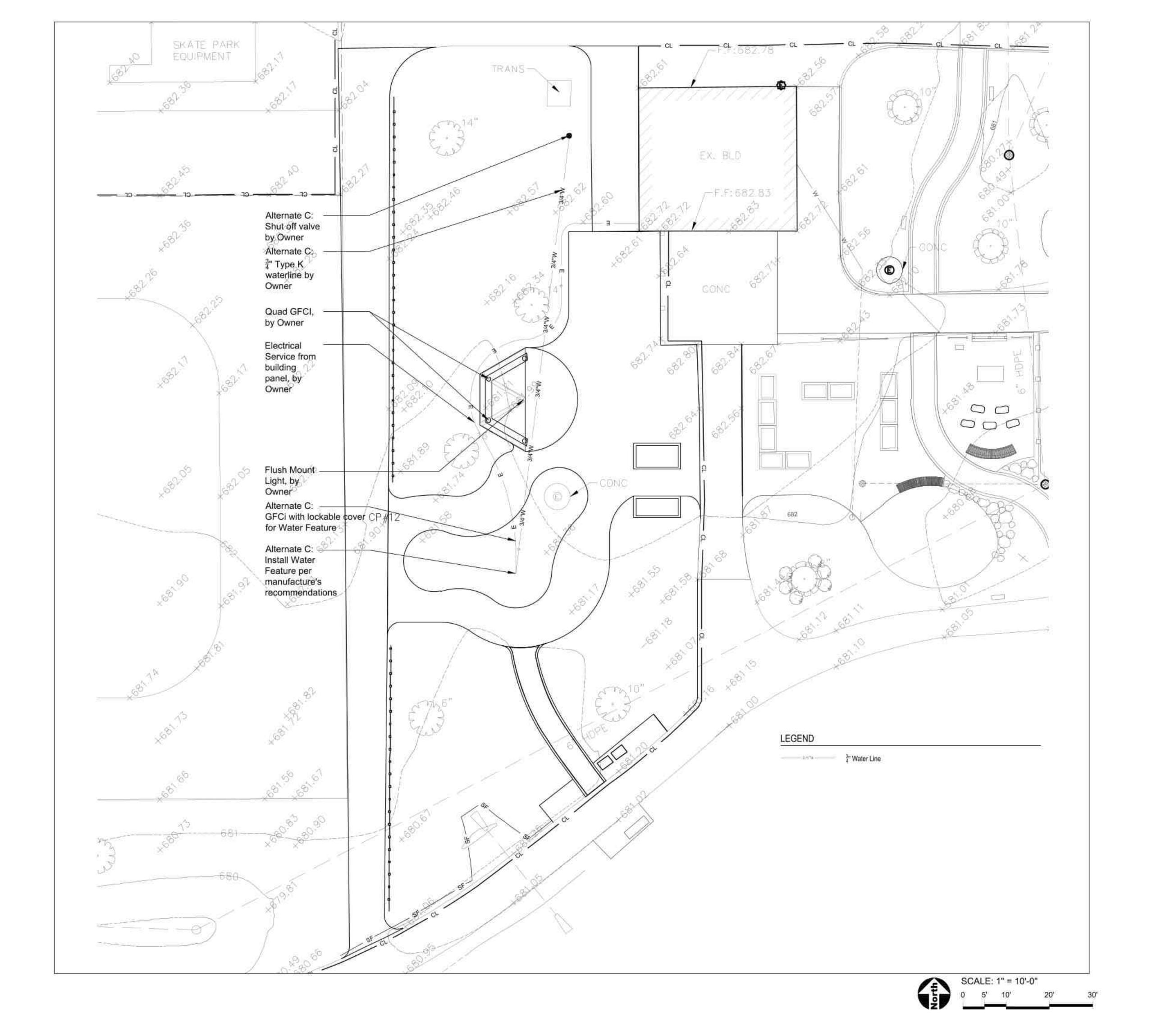
1086

SHEET TITLE

Grading Plan

SHEET NUMBER

L5.0





530 Bernard Drive Buffalo Grove, Illinois 60089 Phone: 847-850-2100

PROJECT

Raupp Museum Nature Classroom Development Phase II

1000 N Buffalo Grove Road, Buffalo Grove, Illinois 60089

PROJECT TEAM



Landscape Architecture & Park Planning 1250 W 18th St, Chicago, Illinois 60608 24042 Lockport St, Plainfield, Illinois 60544 815-254-0091 www.uplandDesign.com

CIVIL ENGINEER
Gewalt Hamilton Associates, Inc.
625 Forest Edge Drive
Vernon Hills, Illinois 60061
Phone: 847-478-9700

AJ/MB	SSUE FOR BID	06DEC2022
	100001011010	5555555
	İ	Î

PROJECT NUMBER

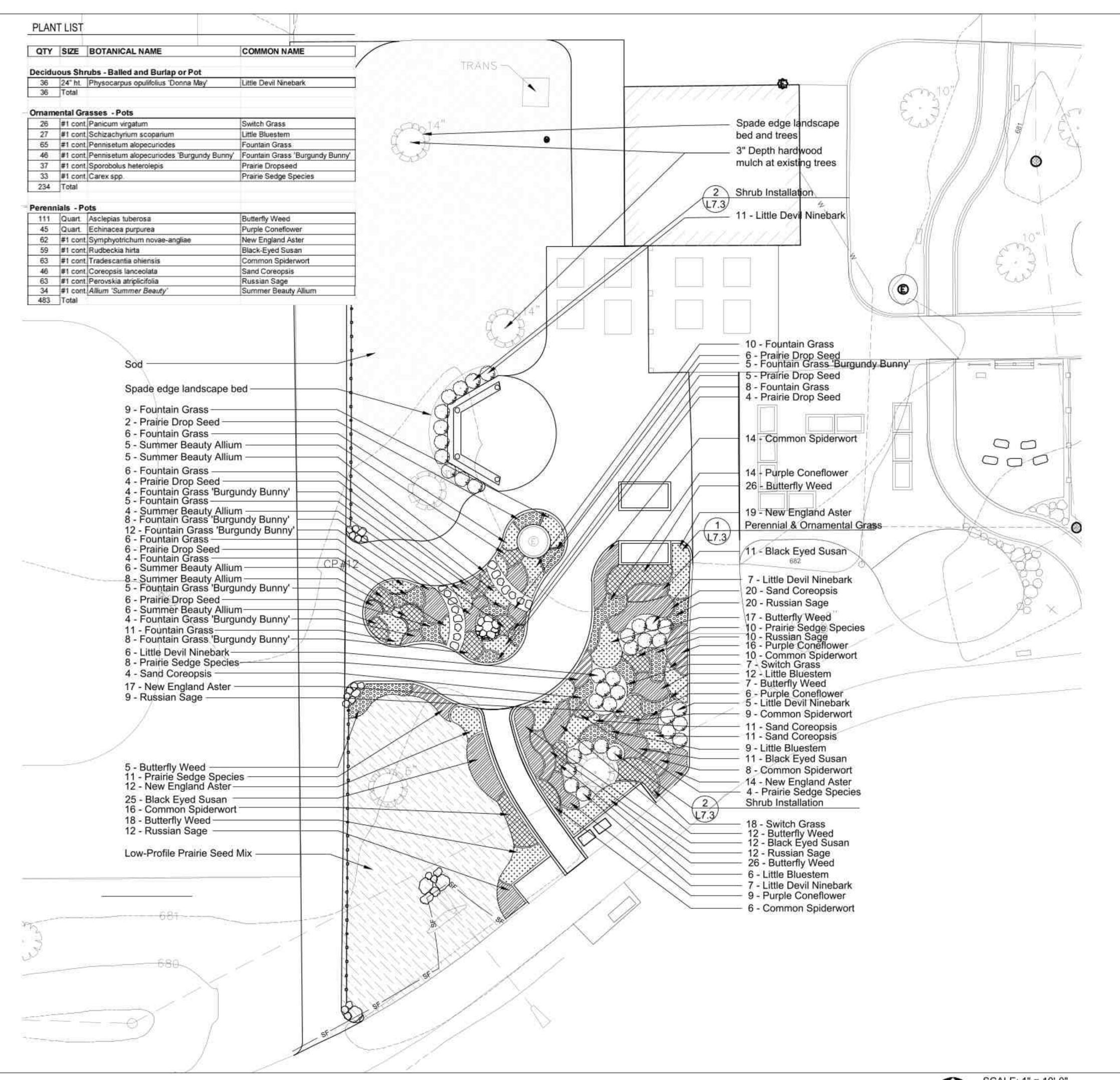
1086

SHEET TITLE

Utility Plan

SHEET NUMBER

L5.1



GENERAL NOTES: LANDSCAPE

- Notes indicated on grading plans shall pertain to landscape plans. Final grade of planting beds shall be as per grading plan.
- The landscape contractor shall be responsible for making themselves familiar with all underground utilities and structures.
- All existing plant material and trees shall be saved and protected unless otherwise noted. Contractor to protect new and existing trees and landscaping from damage and shall restore all areas disturbed as a result of construction.
- Plant material shall be supplied from Northern Illinois nursery stock, shall be dug the planting season it is installed, and shall conform to the American Association of Nurseryman's standards.
 - Plant material shall be size and type specified. Substitution of plant material shall be on a case by case basis and approved in writing by the Owner's Representative. In no case shall plant material be smaller than indicated in the plans.
- Do not willfully proceed with plantings as designed when it is obvious that obstructions and/or grade differences exist that may not have been known during the design process. Such conditions shall be immediately brought to the attention of the Owner's Representative.
- All plant material shall be inspected and approved by the Owner's Representative prior to the installation of any and all plant material. Plant locations shall be flagged in field with Owner's Rep. Final location of all plant material
- shall be subject to approval of the Owner's Representative prior to digging any holes. The landscape contractor is responsible for providing Owner's Representative with 48 hour minimum advance notice prior to planting.
- Plants shall be watered on the day they are planted and maintained with watering until final acceptance of the project.
- Apply a pre-emergent as per manufacturer's specification prior to installing mulch.
- Beds and tree rings (6' diameter) shall have 3" of hardwood shredded mulch applied and a 4" deep spade edge at lawn. Trees that are not located in beds, shall have a tree ring.

Landscape plant material shall be guaranteed for 12 months from final acceptance. Any

- plant 1/3 dead or more shall be replaced under the guarantee. 13. Contractor to prepare landscape beds by roto-tilling 2" of Mushroom Compost into new beds
- Do not add compost nor rote-till within drip line of existing trees. 14. Lawn Seeding shall be under favorable weather conditions, and shall follow dates in
- specification.
- 15. Turf mixes shall be installed and lawn established at all disturbed areas.
- Do not overseed into mulch beds, and paving.
- Contractor shall restore all areas disturbed as a result of construction.

LOW-PROFILE PRAIRIE SEED MIX

LOW GROW SEED MIX

COMMON NAME	PLS OZIACR
Side-Oats Grama	16
Prairie Sedge Species	4
The second second second second second second second second second second second second second second second second second second second second second second second second second second second second second second second second second second second second second second second second second second second second second second second second second second second second second second second second second second second second second second second second second second second second second second second second second second second second second second second second second second second second second second second second second second second second second second second second second second second second second second second second second second second second second second second second second second second second second second second second second second second second second second second second second second second second second second second second second second second second second second second second second second second second second second second second second second second second second second second second second second second second second second second second second second second second second second second second second second second second second second second second second second second second second second second second second second second second second second second second second second second second second second second second second second second second second second second second second second second second second second second second second second second second second second second second second second second second second second second second second second second second second second second second second second second second second second second second second second second second second second second second second second second second second second second second second second second second second second second second second second second second second second second second second second second secon	32
June Grass	1
Switch Grass	1
Little Bluestern	36
Tota	90
Common Oat	360
Annual Rye	100
And the state of the State of State of State of State of State of State of State of State of State of State of State of State of State of State of State of State of State of State of State of State of State of State of State of State of State of State of State of State of State of State of State of State of State of State of State of State of State of State of State of State of State of State of State of State of State of State of State of State of State of State of State of State of State of State of State of State of State of State of State of State of State of State of State of State of State of State of State of State of State of State of State of State of State of State of State of State of State of State of State of State of State of State of State of State of State of State of State of State of State of State of State of State of State of State of State of State of State of State of State of State of State of State of State of State of State of State of State of State of State of State of State of State of State of State of State of State of State of State of State of State of State of State of State of State of State of State of State of State of State of State of State of State of State of State of State of State of State of State of State of State of State of State of State of State of State of State of State of State of State of State of State of State of State of State of State of State of State of State of State of State of State of State of State of State of State of State of State of State of State of State of State of State of State of State of State of State of State of State of State of State of State of State of State of State of State of State of State of State of State of State of State of State of State of State of State of State of State of State of State of State of State of State of State of State of State of State of State of State of State of State of State of State of State of State of State of State of State of State of State of State of State of State of State of State of State of	460
10000	
Lead Plant	0.5
Common Mikweed	2
Butterfly Weed	2
	2
CALCAST AND THE STATE OF THE STATE OF THE STATE OF THE STATE OF THE STATE OF THE STATE OF THE STATE OF THE STATE OF THE STATE OF THE STATE OF THE STATE OF THE STATE OF THE STATE OF THE STATE OF THE STATE OF THE STATE OF THE STATE OF THE STATE OF THE STATE OF THE STATE OF THE STATE OF THE STATE OF THE STATE OF THE STATE OF THE STATE OF THE STATE OF THE STATE OF THE STATE OF THE STATE OF THE STATE OF THE STATE OF THE STATE OF THE STATE OF THE STATE OF THE STATE OF THE STATE OF THE STATE OF THE STATE OF THE STATE OF THE STATE OF THE STATE OF THE STATE OF THE STATE OF THE STATE OF THE STATE OF THE STATE OF THE STATE OF THE STATE OF THE STATE OF THE STATE OF THE STATE OF THE STATE OF THE STATE OF THE STATE OF THE STATE OF THE STATE OF THE STATE OF THE STATE OF THE STATE OF THE STATE OF THE STATE OF THE STATE OF THE STATE OF THE STATE OF THE STATE OF THE STATE OF THE STATE OF THE STATE OF THE STATE OF THE STATE OF THE STATE OF THE STATE OF THE STATE OF THE STATE OF THE STATE OF THE STATE OF THE STATE OF THE STATE OF THE STATE OF THE STATE OF THE STATE OF THE STATE OF THE STATE OF THE STATE OF THE STATE OF THE STATE OF THE STATE OF THE STATE OF THE STATE OF THE STATE OF THE STATE OF THE STATE OF THE STATE OF THE STATE OF THE STATE OF THE STATE OF THE STATE OF THE STATE OF THE STATE OF THE STATE OF THE STATE OF THE STATE OF THE STATE OF THE STATE OF THE STATE OF THE STATE OF THE STATE OF THE STATE OF THE STATE OF THE STATE OF THE STATE OF THE STATE OF THE STATE OF THE STATE OF THE STATE OF THE STATE OF THE STATE OF THE STATE OF THE STATE OF THE STATE OF THE STATE OF THE STATE OF THE STATE OF THE STATE OF THE STATE OF THE STATE OF THE STATE OF THE STATE OF THE STATE OF THE STATE OF THE STATE OF THE STATE OF THE STATE OF THE STATE OF THE STATE OF THE STATE OF THE STATE OF THE STATE OF THE STATE OF THE STATE OF THE STATE OF THE STATE OF THE STATE OF THE STATE OF THE STATE OF THE STATE OF THE STATE OF THE STATE OF THE STATE OF THE STATE OF THE STATE OF THE STATE OF THE STATE OF THE STATE OF THE STATE OF THE STATE OF THE ST	10
Sand Coreopsis	5
Prairie Coreopsis	-11
White Prairie Clover	1.5
Purple Prairie Clover	1.5
Illinois Sensitive Plant	3
Broad-Leaved Purple Coneflower	8
Rattlesnake Master	2
Round-Headed Bush Clover	2
Rough Blazing Star	0.5
Wild Lupine	4
Wild Bergamot	0.5
Stiff Goldenrod	1
Wild Quinine	1
Foxglove Beard Tongue	0.5
Hairy Beard Tongue	- 31
Yellow Coneflower	4
Black-Eyed Susan	5
Sweet Black-Eyed Susan	1
Prairie Dock	11
Showy Goldenrod	0.5
Heath Aster	0.25
1100011001	0.40
	Prairie Sedge Species Canada Wild Rye June Grass Switch Grass Little Bluestern Tota Common Oat Annual Rye Tota Lead Plant Common Milkweed Butterfly Weed White Wild Indigo Partridge Pea Sand Coreopsis Prairie Coreopsis Prairie Coreopsis White Prairie Clover Illinois Sensitive Plant Broad-Leaved Purple Coneflower Rattlesnake Master Round-Headed Bush Clover Rough Blazing Star Wild Lupine Wild Bergamot Stiff Goldenrod Wild Quinine Foxglove Beard Tongue Hairy Beard Tongue Yellow Coneflower Black-Eyed Susan Sweet Black-Eyed Susan Prairie Dock Showy Goldenrod

LEGEND

Tradescantia ohiensis

Symphyotrichum novae-angliae

Perennial and Groundcover (hatch symbol varies)

Upland Native Seed Mix



Construction Limits / Construction Fence Note: See Sheet 7.2 for Landscape Details, and see specifications for the seed mix information.

New England Aster

Common Spiderwort



530 Bernard Drive Buffalo Grove, Illinois 60089 Phone: 847-850-2100

PROJECT

Raupp Museum **Nature** Classroom Development Phase II

1000 N Buffalo Grove Road, Buffalo Grove, Illinois 60089

PROJECT TEAM



uplandDesign Itd

Landscape Architecture & Park Planning 1250 W 18th St, Chicago, Illinois 60608 24042 Lockport St, Plainfield, Illinois 60544 815-254-0091 www.uplandDesign.com

CIVIL ENGINEER Gewalt Hamilton Associates, Inc. 625 Forest Edge Drive Vernon Hills, Illinois 60061 Phone: 847-478-9700

REVIS	IONS	
AJ/MB	SSUE FOR BID	06DEC202

ORIGINAL ISSUE DATE

PROJECT NUMBER 1086

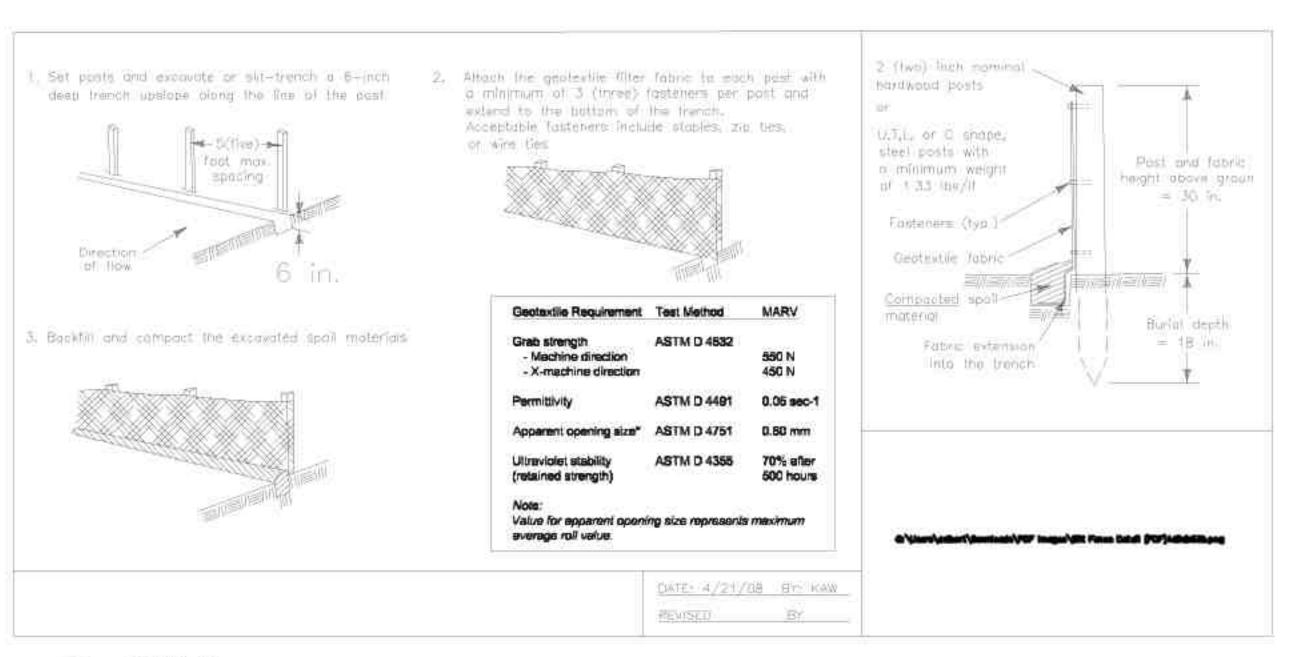
SHEET TITLE

0.5




SHEET NUMBER

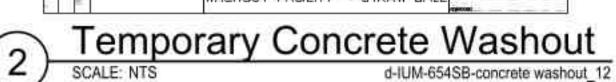
L6.0

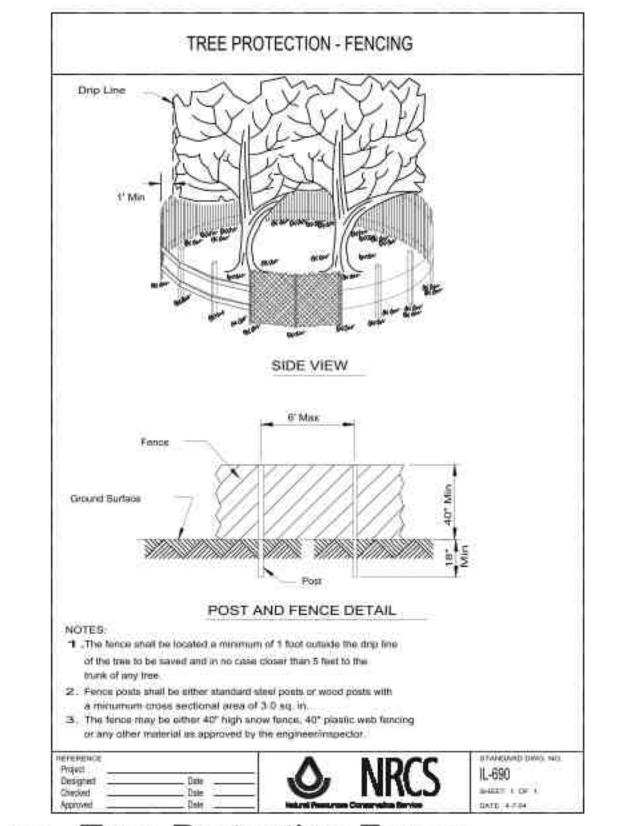


1) Silt Fence

d-IUM 620B-silt fence_12

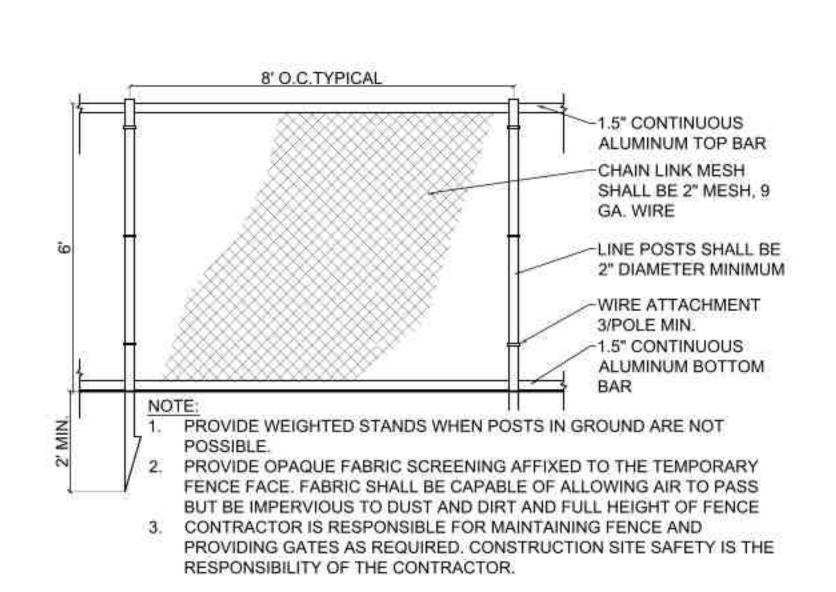






Tree Protection Fence

3 SCALE: NTS d-NRCS-IL690-tree protection fence_12



6' High Construction Fence

SCALE: 1/2"=1'-0" Construction Fence_24



530 Bernard Drive Buffalo Grove, Illinois 60089 Phone: 847-850-2100

PROJECT

Raupp Museum Nature Classroom Development Phase II

1000 N Buffalo Grove Road, Buffalo Grove, Illinois 60089

PROJECT TEAM



Landscape Architecture & Park Planning 1250 W 18th St, Chicago, Illinois 60608 24042 Lockport St, Plainfield, Illinois 60544 815-254-0091 www.uplandDesign.com

GIVIL ENGINEER
Gewalt Hamilton Associates, Inc.
625 Forest Edge Drive
Vernon Hills, Illinois 60061
Phone: 847-478-9700

AJ/MB	ISSUE FOR BID	06DEC2022
	1	1

ORIGINAL ISSUE DATE

PROJECT NUMBER

1086

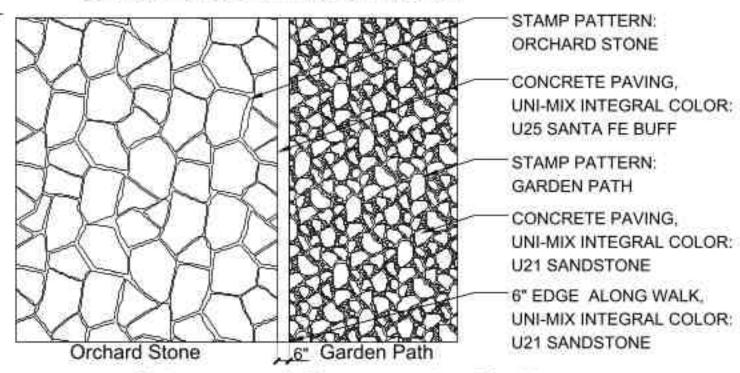
SHEET TITLE

Construction Details

SHEET NUMBER

L7.0

- 1. INSTALL PER MANUFACTURER'S RECOMMENDATIONS
- 2. INTEGRAL COLOR AND STAMP PATTERN AS MANUFACTURED BY BUTTERFIELD COLOR OR APPROVED EQUAL.
- CONTRACTOR SHALL APPLY CLEAR LIQUID RELEASE AGENT AND SILANE / SILOXANE SEALER.
- 4. SUBMIT ALL COLOR AND STAMP SAMPLES FOR APPROVAL BY OWNER'S REPRESENTATIVE FOR APPROVAL.



Concrete Paving

NOTE: SEE PATTERN DETAIL

FOR INTEGRAL COLOR AND

PATTERN DETAIL

d-conc pay-5_8

3 CONCRETE JOINTS

-3500 PSI (minimum)

SYNTHETIC FIBER

DIRECTION, SCORE

-COMPACTED CA-6

PATTERN TO CREATE UNIFORM SQUARES /

BROOM FINISH

CONCRETE WITH WITH

REINFORCING, MEDIUM

PERPENDICULAR TO PATH

RECTANGLES PER PLAN

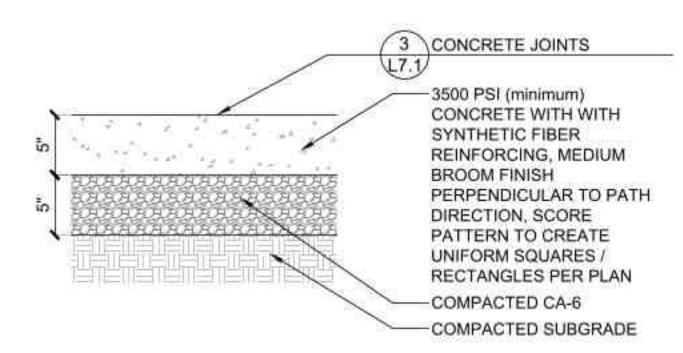
-COMPACTED SUBGRADE

d-concrete stamp_48

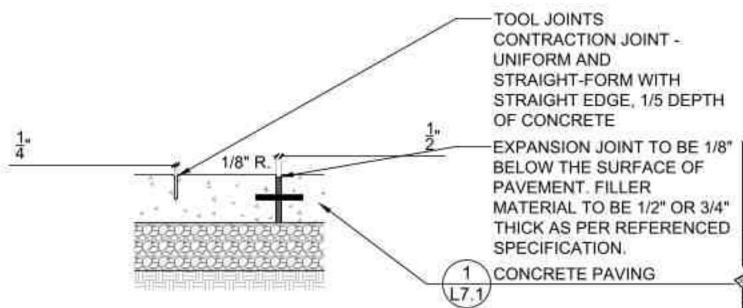
1 ff _3" SLOTS

det-curb play

1. INTEGRAL COLOR UNI-MIX COLORS: U25 SANTA FE BUFF, U21 SANDSTONE



2 Paving - Integral Color



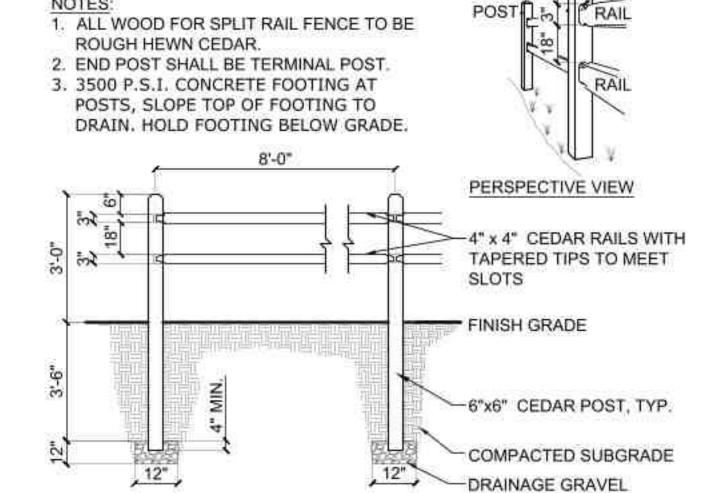
NOTES:

- 1. JOINTS PLAN TAKES PRIORITY OVER NOTES EXCEPT
- FOR MAXIMUM SPACING. 2. CONTRACTION JOINTS TO BE PLACED 10' O.C. MAXIMUM
- 3. EXPANSION JOINTS TO BE PLACED 30' O.C. MAXIMUM
- 4. PLACE EXPANSION JOINTS BETWEEN NEW CONCRETE POURS AND INSTALL 8" EPOXY COATED BARS, 12" O.C.
- CURB JOINTS TO MATCH CONCRETE PAVING WHERE APPLICABLE
- 6. NO 'CALIFORNIA JOINTS'

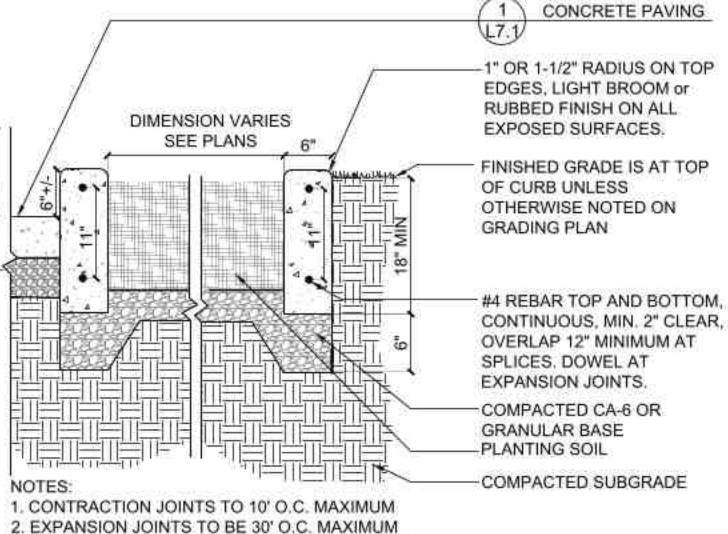


d-conc_joints_8.dwg

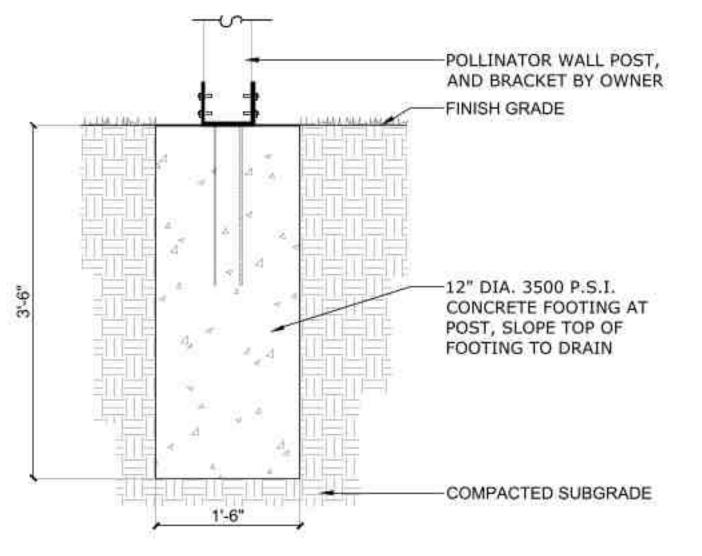
Stamped Concrete Pattern



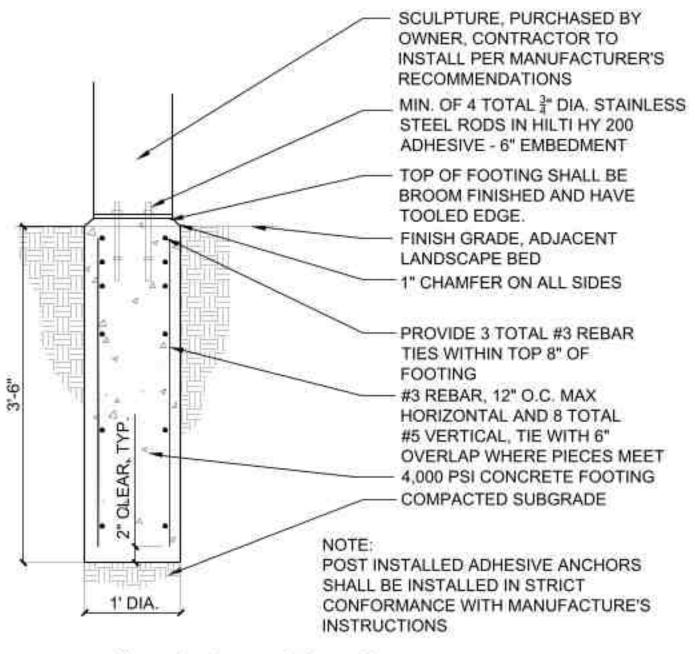




Raised Curb Planter







Sculpture Footing

d-sculpture-footing 12



530 Bernard Drive Buffalo Grove, Illinois 60089 Phone: 847-850-2100

PROJECT

Raupp Museum **Nature** Classroom Development Phase II

1000 N Buffalo Grove Road. Buffalo Grove, Illinois 60089

PROJECT TEAM



uplandDesign Itd Landscape Architecture & Park Planning 1250 W 18th St, Chicago, Illinois 60608 24042 Lockport St, Plainfield, Illinois 60544

815-254-0091 www.uplandDesign.com

CIVIL ENGINEER Gewalt Hamilton Associates, Inc. 625 Forest Edge Drive Vernon Hills, Illinois 60061 Phone: 847-478-9700

AJ/MB	SSUE FOR BID	06DEC2022

PROJECT NUMBER

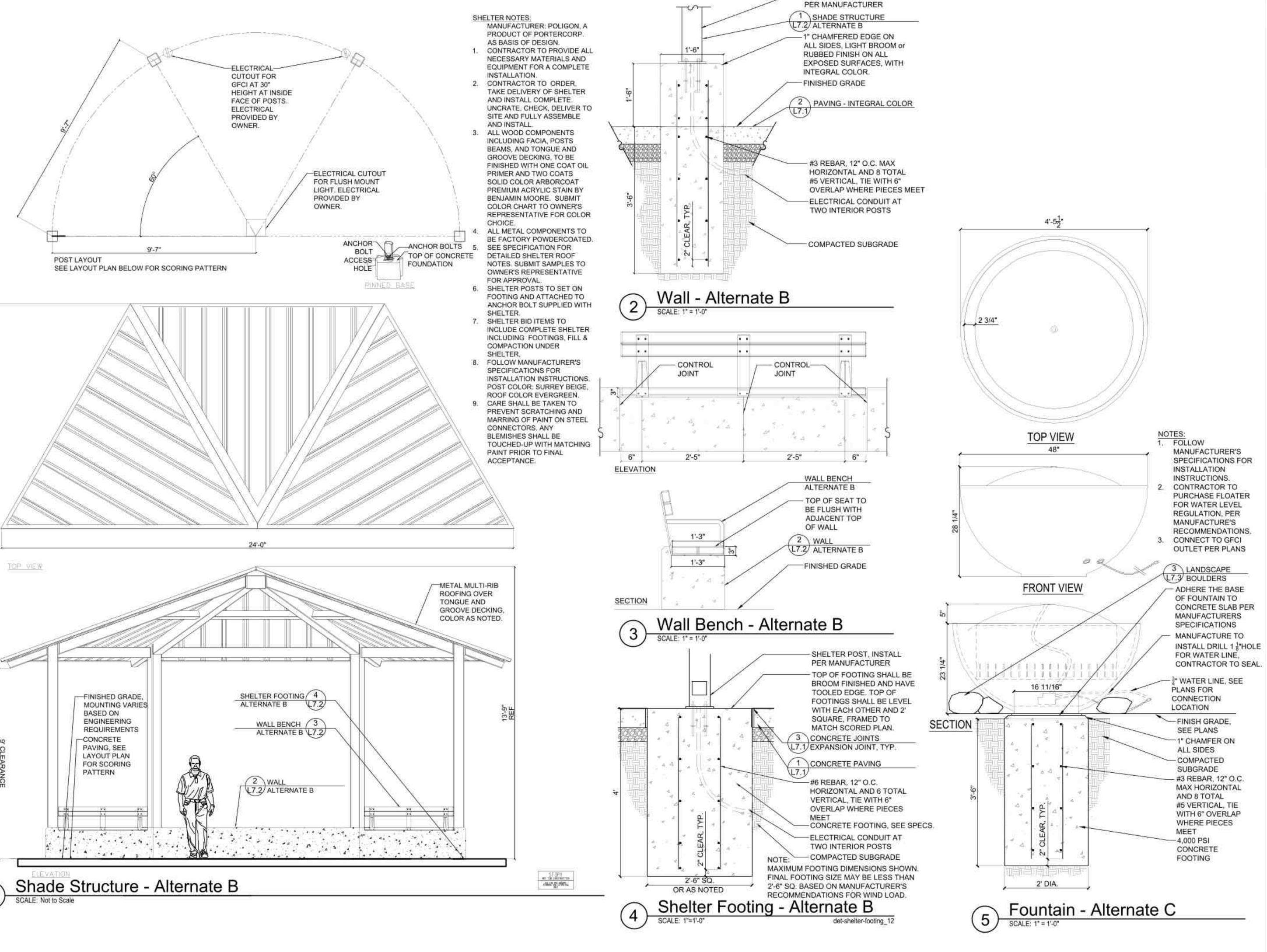
1086

SHEET TITLE

Construction **Details**

SHEET NUMBER

L7.1



SHELTER POST, INSTALL



530 Bernard Drive Buffalo Grove, Illinois 60089 Phone: 847-850-2100

PROJECT

Raupp Museum Nature Classroom Development Phase II

1000 N Buffalo Grove Road, Buffalo Grove, Illinois 60089

PROJECT TEAM



Landscape Architecture & Park Planning 1250 W 18th St, Chicago, Illinois 60608

24042 Lockport St, Plainfield, Illinois 60544

815-254-0091 www.uplandDesign.com

CIVIL ENGINEER
Gewalt Hamilton Associates, Inc.
625 Forest Edge Drive
Vernon Hills, Illinois 60061

Phone: 847-478-9700

REV	SIC	ONS
LAT.	OI.	7140

ИМВ	SSUE FOR BID	06DEC2022
		ĺ

ORIGINAL ISSUE DATE

PROJECT NUMBER

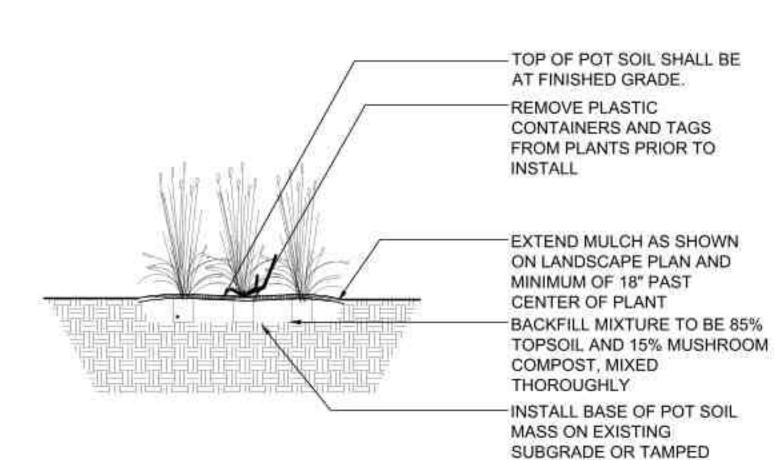
1086

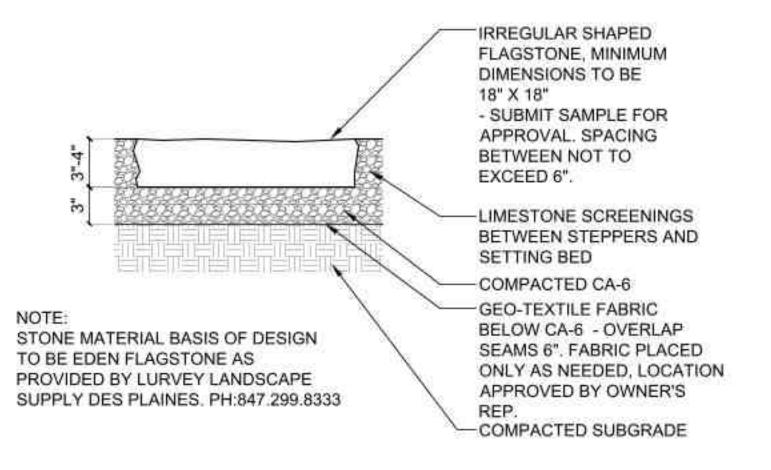
SHEET TITLE

| Construction | Details

SHEET NUMBER

L7.2





Perennial & Ornamental Grass Installation

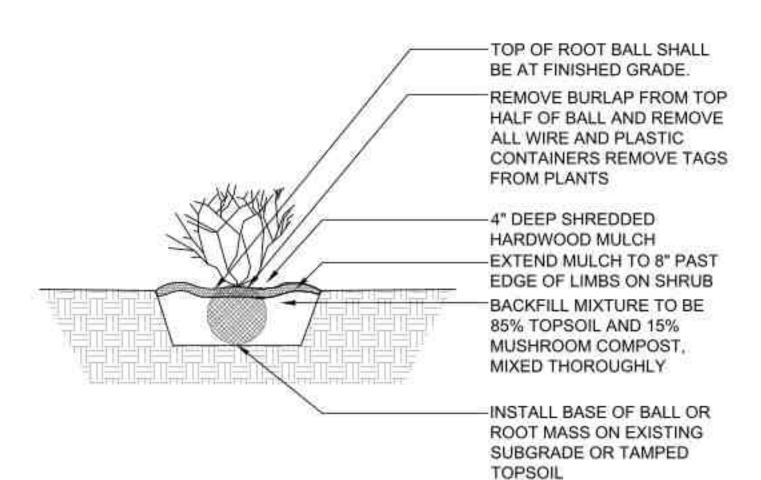
TOPSOIL

d-plant-shrub_12

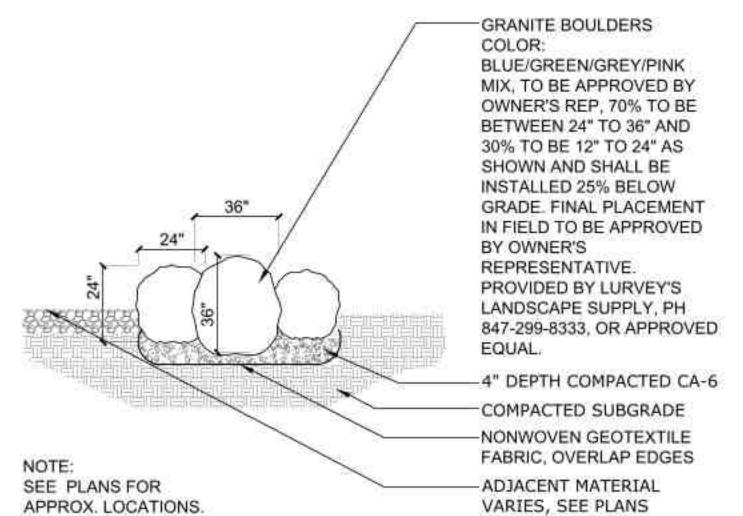
4 Limestone Steppers - Irregular

SCALE: 1 1/2" = 1'-0"

d-limestone steppers_8



Shrub Installation







530 Bernard Drive Buffalo Grove, Illinois 60089 Phone: 847-850-2100

PROJECT

Raupp Museum Nature Classroom Development Phase II

1000 N Buffalo Grove Road, Buffalo Grove, Illinois 60089

PROJECT TEAM



uplandDesign Itd

Landscape Architecture & Park Planning
1250 W 18th St, Chicago, Illinois 60608

24042 Lockport St, Plainfield, Illinois 60544

815-254-0091 www.uplandDesign.com

CIVIL ENGINEER
Gewalt Hamilton Associates, Inc.
625 Forest Edge Drive
Vernon Hills, Illinois 60061
Phone: 847-478-9700

ocurrence.	tenium man min	[aanmaaaaa
AYMR	ISSUE FOR BID	06DEC2022
	Î	

ORIGINAL ISSUE DATE

PROJECT NUMBER

1086

SHEET TITLE

Construction Details

SHEET NUMBER

L7.3

Doty & Sons Concrete Products, Inc. SYCAMORE PICNIC TABLE ITEM - T7384 Wheelchair Accessible

DIMENSIONS:

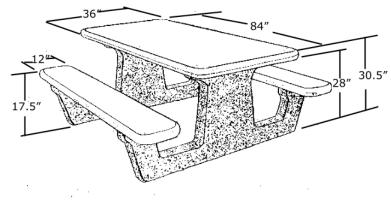
Total Size:

84" Long x 68" Wide x 30 1/2" High

Total Weight: 1,620 lbs.

Top: 84" X 36" X 2 1/2", WT. 625 lbs. Legs: 66" X 4" X 28", WT. 288 lbs each Seats: 72" X 12" X 2 1/2", 180 lbs. each

Seating Capacity: 6 - 8 people



T7384 Sycamore Picnic Table

CONCRETE SPECIFICATIONS:

<u>Sand</u>: washed torpedo sand. <u>Stone</u>: 3/8" washed gravel. <u>Cement:</u> very light gray color, 7 to 7 1/2 bags per cubic yard. <u>Water reducers</u> used to increase strength & durability. <u>Chemically entrained air (6-8%)</u> causes concrete to be salt & chloride resistant. <u>Average strength (after 28 days) - 5000 PSI (compression strength varies depending on chosen finish)</u>. Concrete cured indoors under plastic cover before exposure to outside elements.

REINFORCING: 3/8" steel rebar cages suspended in concrete.

All material used in this product meets ASTM standards.

FINISH:

Standard Finish is Light Sandblast finish: SB1, SB6 and SB7. Other SB finishes available by special order. See color brochure or visit www.dotyconcrete.com for more information. Samples available upon request.

OPTIONAL SEALER:

Optional Two (2) coats of Acrylic Sealer is strongly recommended to enhance and deepen the color of the finish and to provide protection against the elements. Your choice of Non-Gloss Sealer (ACR2) or Semi-Gloss Acrylic Sealer (ACR3).

HARDWARE: All necessary assembly hardware included.

ASSEMBLY: Assembly instructions included with each order.

Doty & Sons Concrete Products, Inc. 1275 E. State St., Sycamore, IL 60178 Toll Free: 800-233-3907 Fax: 815-895-8035

Web Site: www.dotyconcrete.com

Project Type (From ab Project Category (From Above)	Media File #/Name	Project Category Cost	ADA Portion of Project Cates	% ADA Dollars Requested
Routes and Surfaces Design Services	Upland_Design_Nature_	19400	1940	10.00%
Routes and Surfaces Walking Surfaces	Hacienda_Nature_Classr	5236	3272.5	62.50%
Routes and Surfaces Accessible Routes	Hacienda_Nature_Classr	46496	29060	62.50%
Recreation Facilities a Benches-Picnic Tables	Hacienda_Nature_Classr	3900	3900	100.00%
				#DIV/0!
				_

#DIV/0!
#DIV/0!
#DIV/0!
#DIV/0!
#DIV/0!
#DIV/0!
#DIV/0!
#DIV/0!
#DIV/0!
#DIV/0!
#DIV/0!
#DIV/0!
#DIV/0!
#DIV/0!
#DIV/0!
#DIV/0!
#DIV/0!
#DIV/0!
#DIV/0!
#DIV/0!

Total Project Cost75032Total ADA Portion of Project Cost38172.5Total % of ADA Dollars Requested50.87%